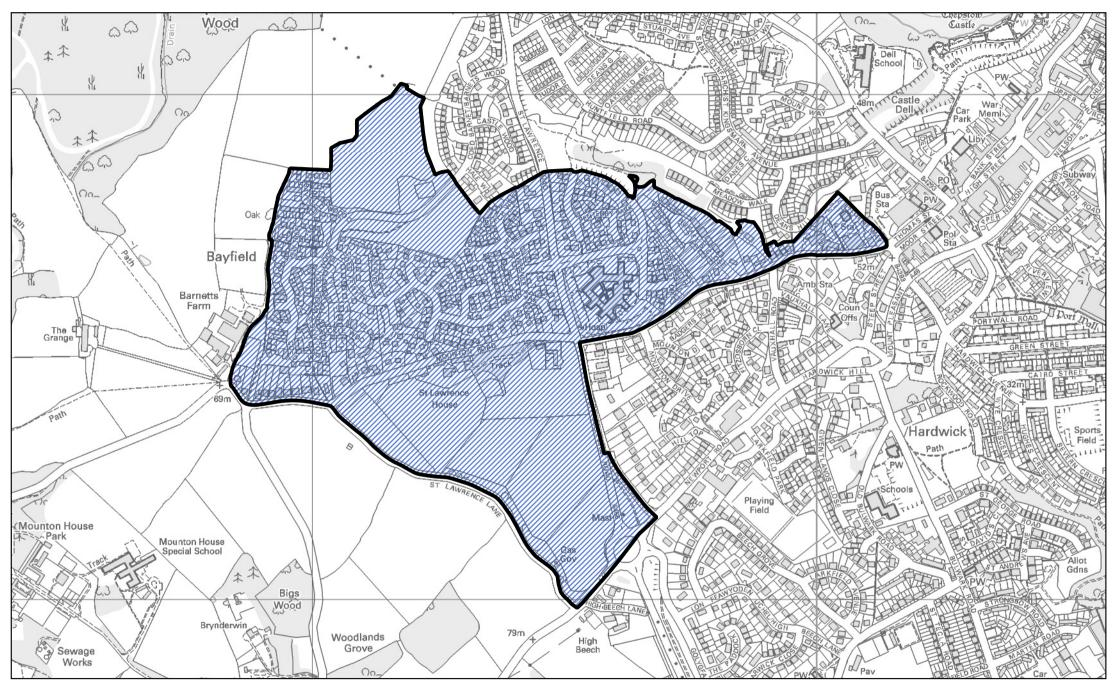


Area transferred from the St Marys ward to the St Kingsmark ward of the community of Chepstow

0 90 180 m





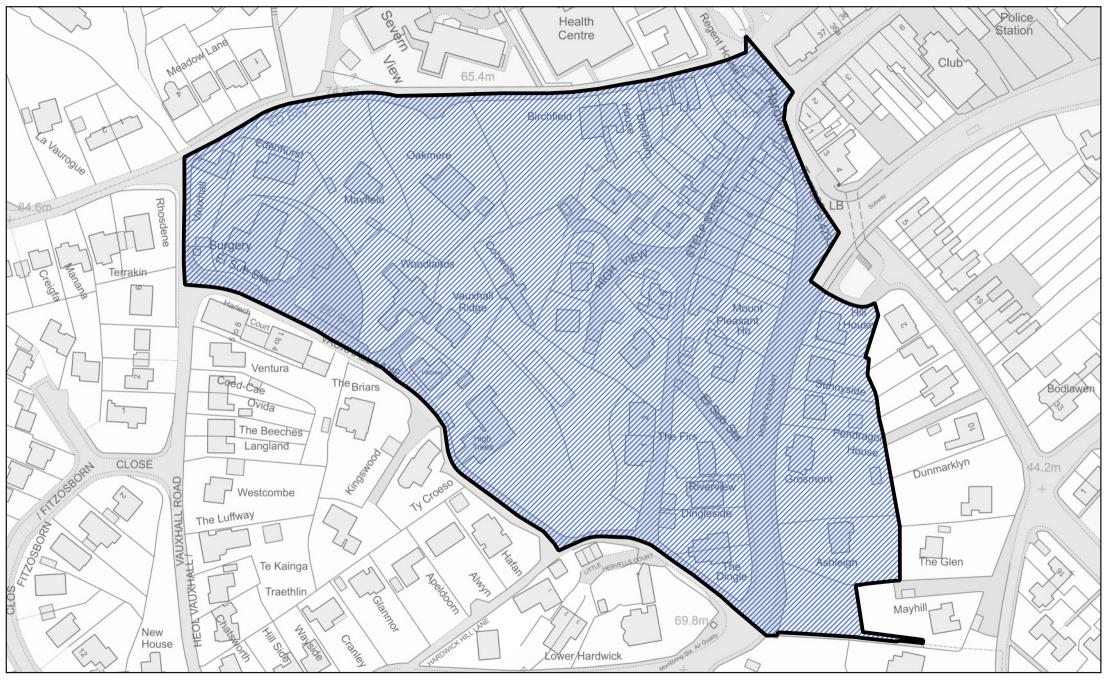
Area transferred from the St Kingsmark ward to the Mount Pleasant ward of the community of Chepstow

0 200 400 m



1:7,500





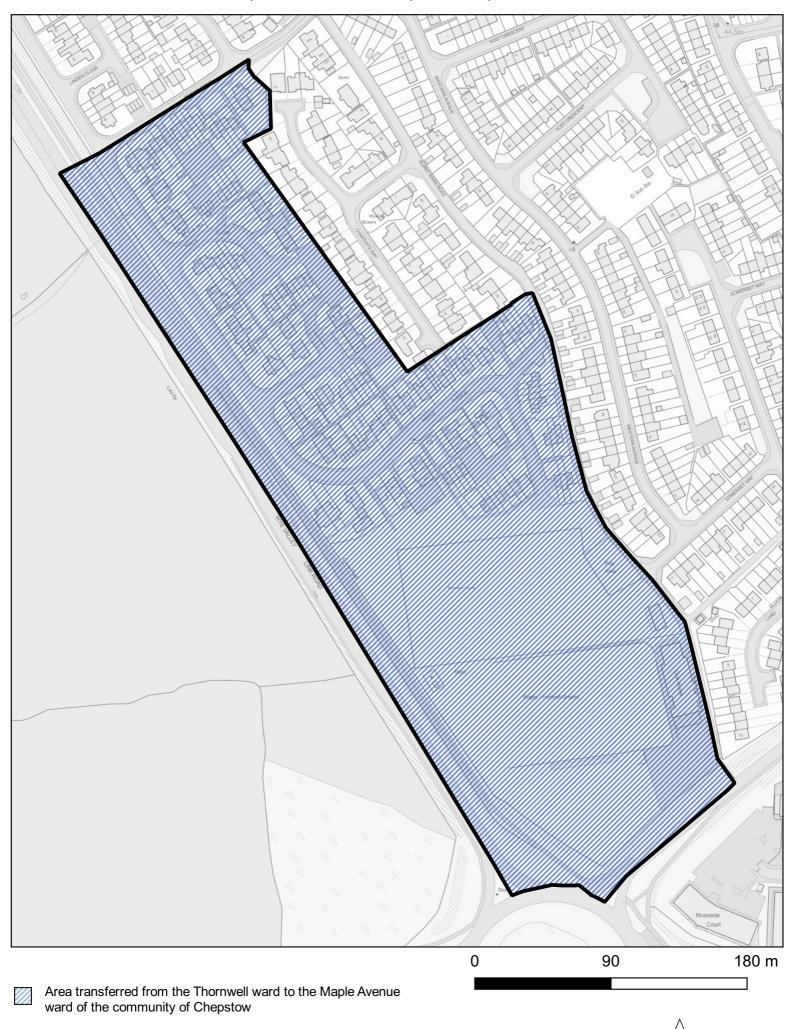
Area transferred from the St Marys ward to the Mount Pleasant ward of the community of Chepstow

0 50 100 m

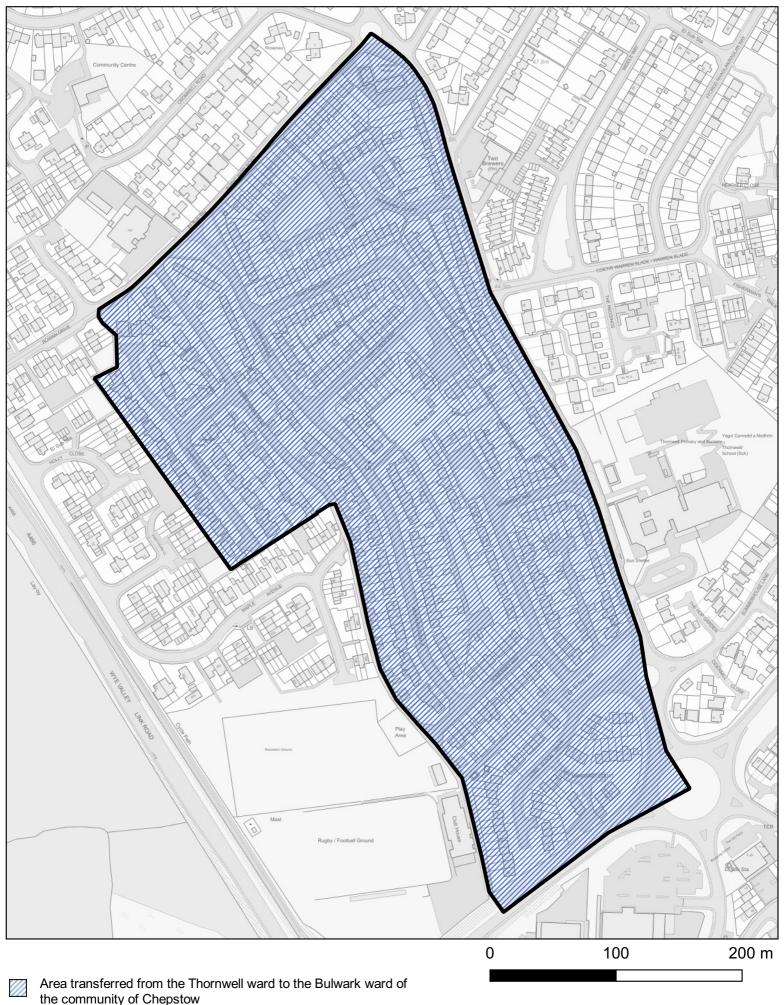


1:1,500

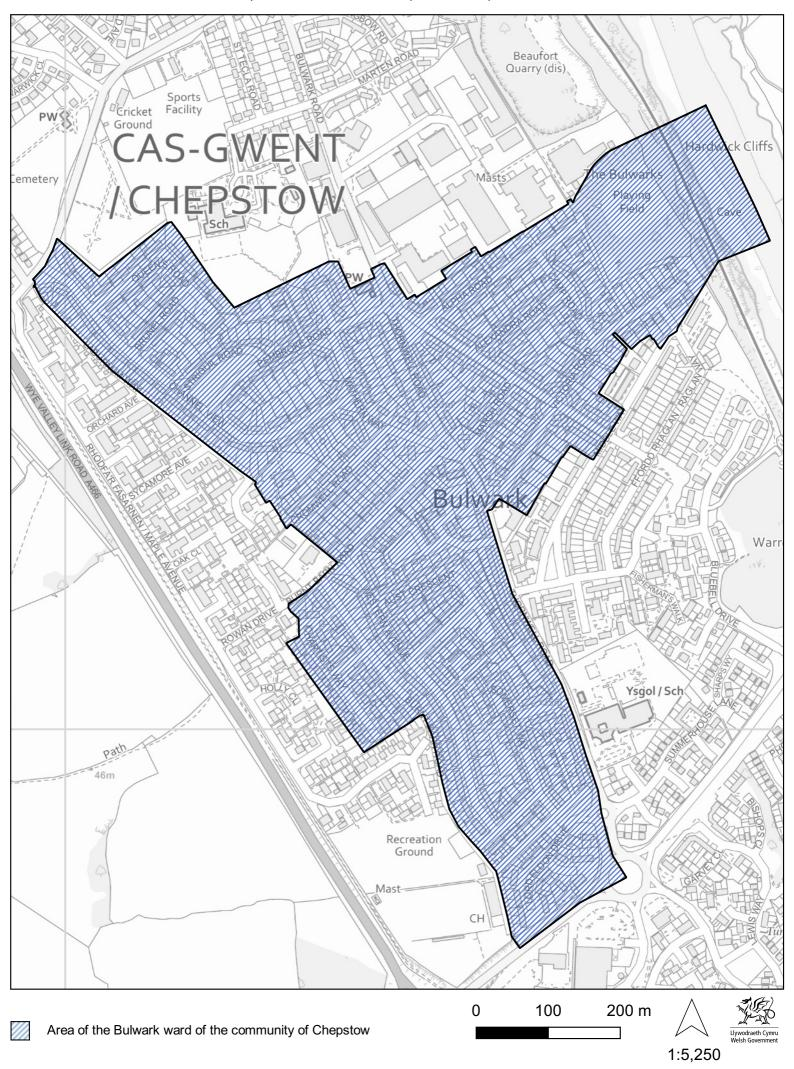


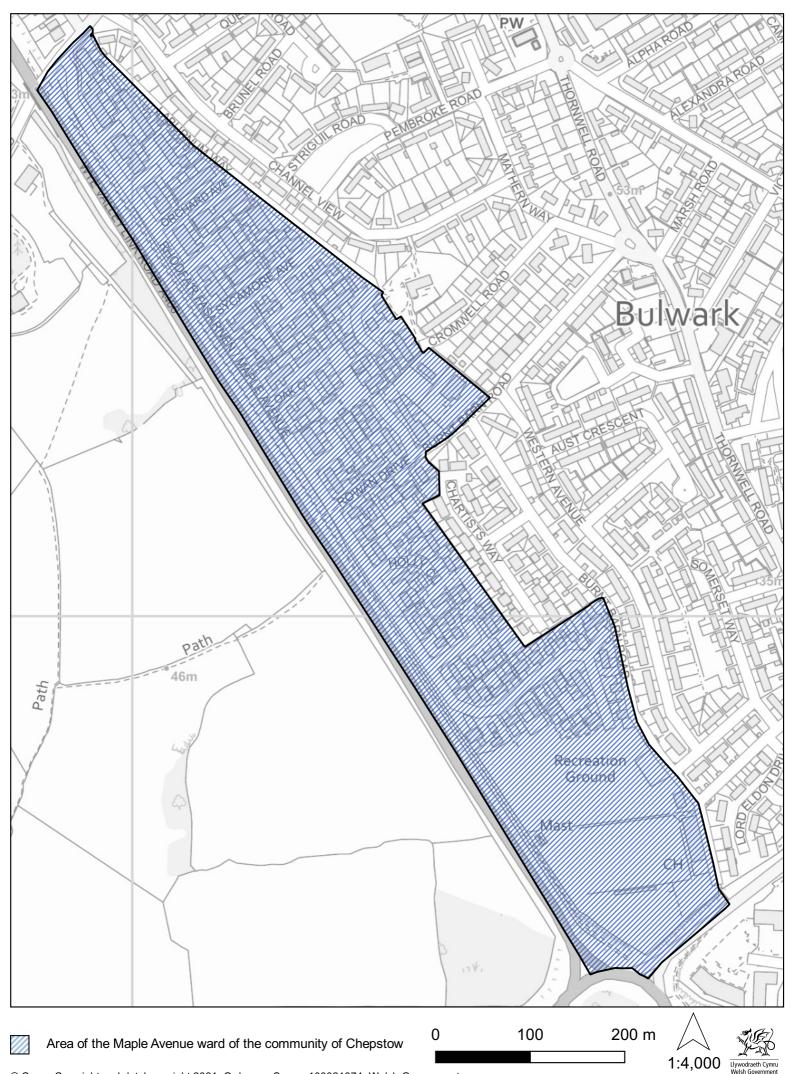


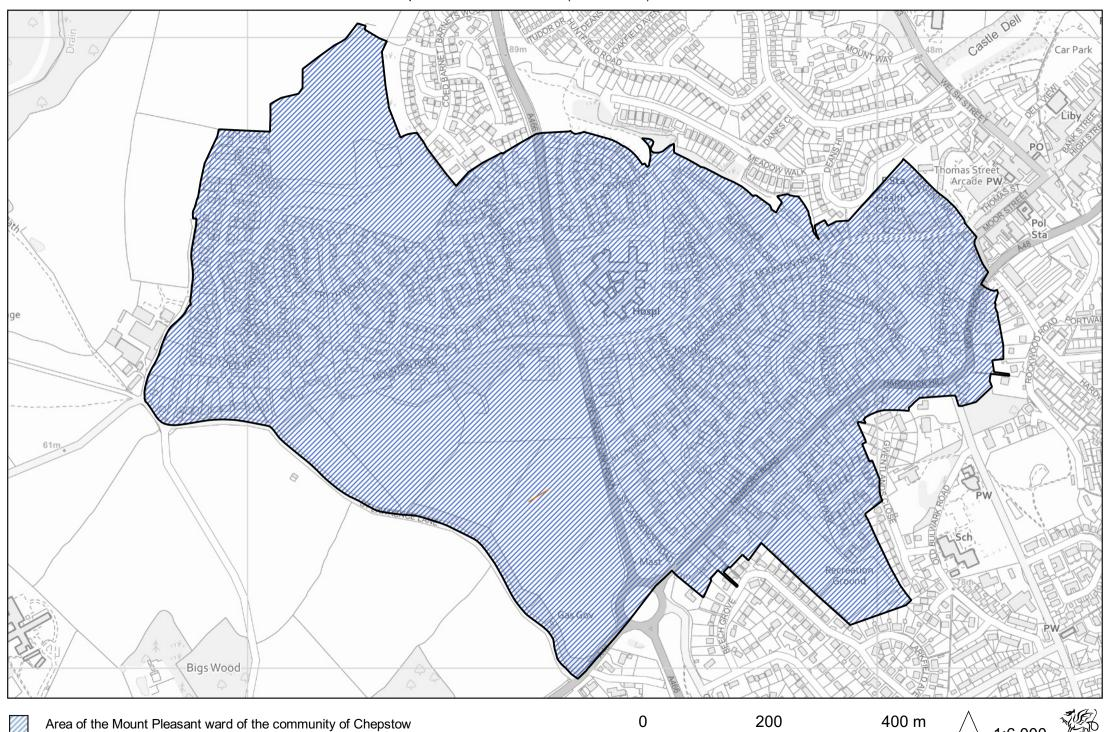
1:2,500

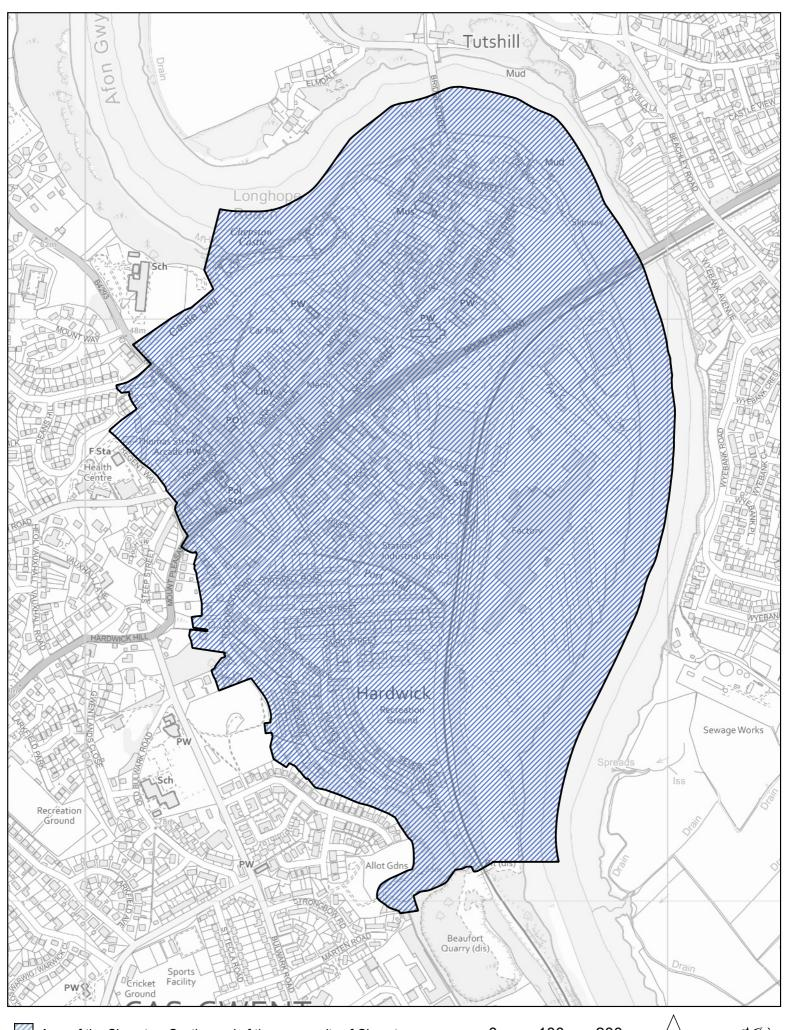


1:3,000



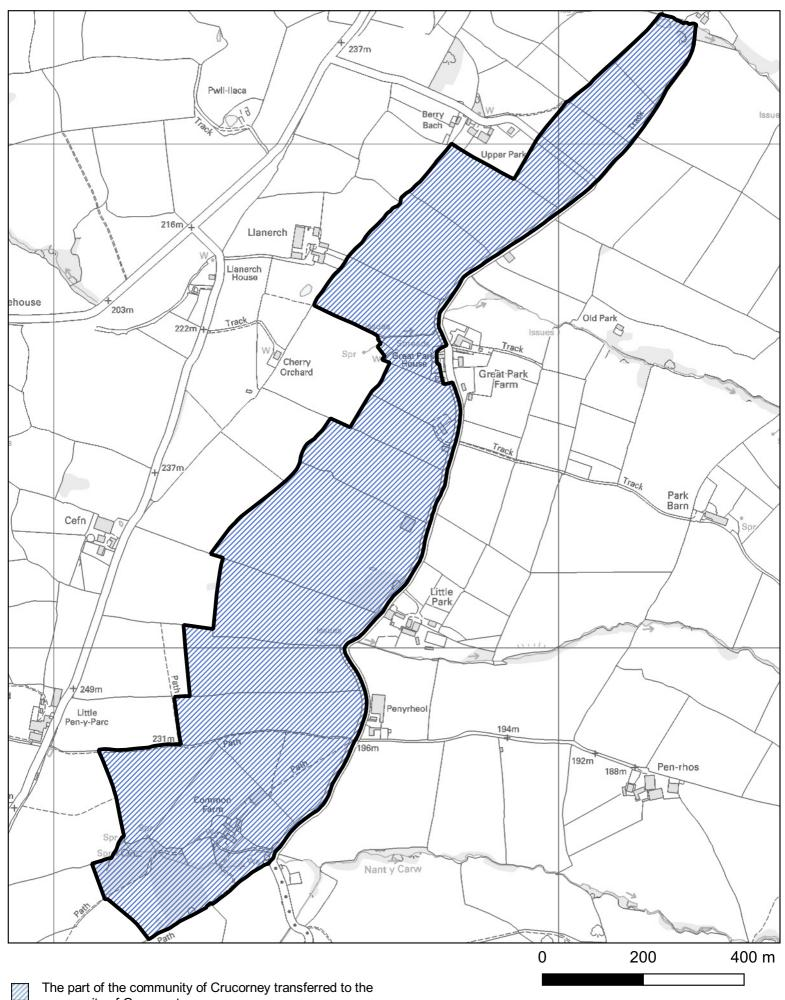






Area of the Chepstow Castle ward of the community of Chepstow

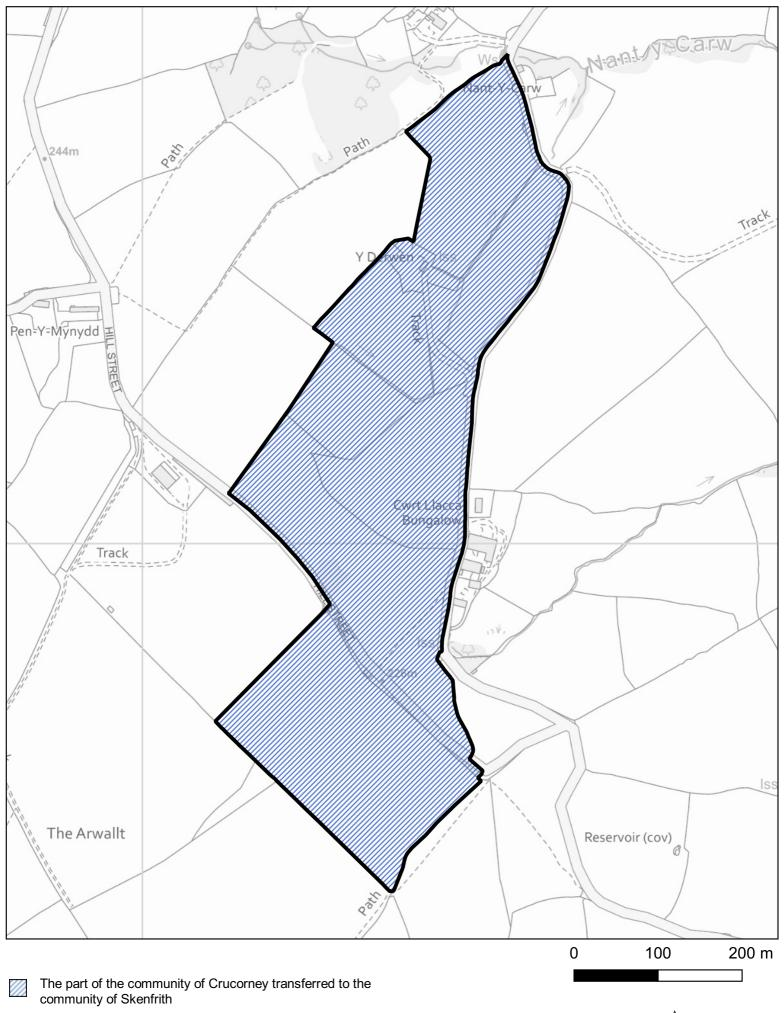
0 100 200 m 1:6,500



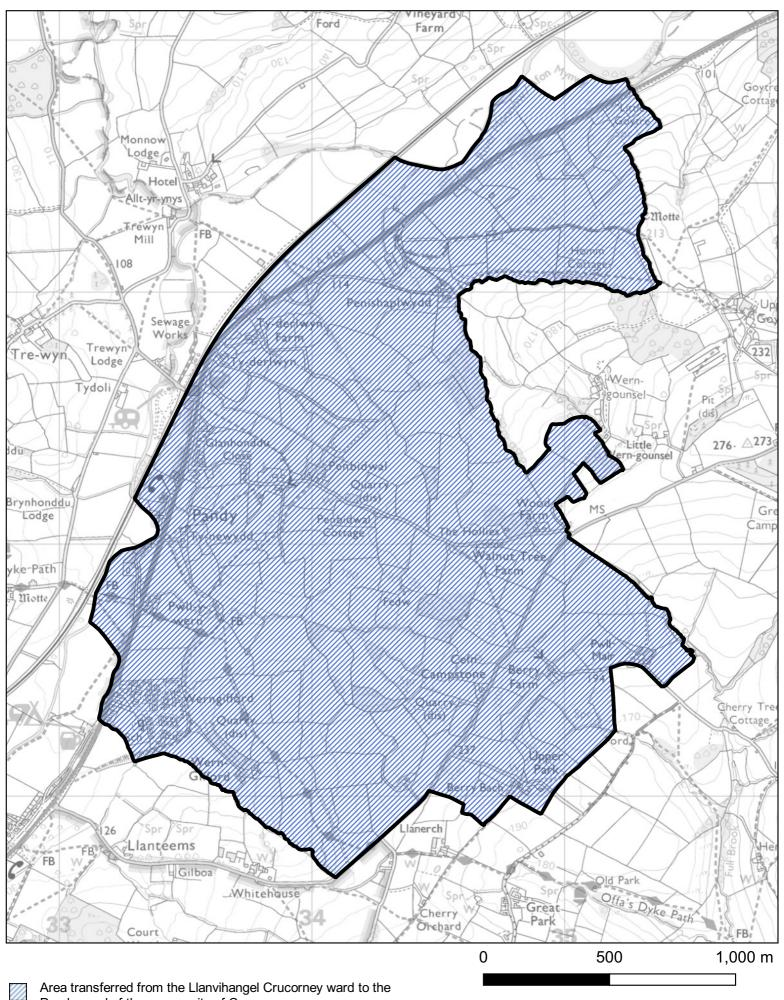
community of Grosmont





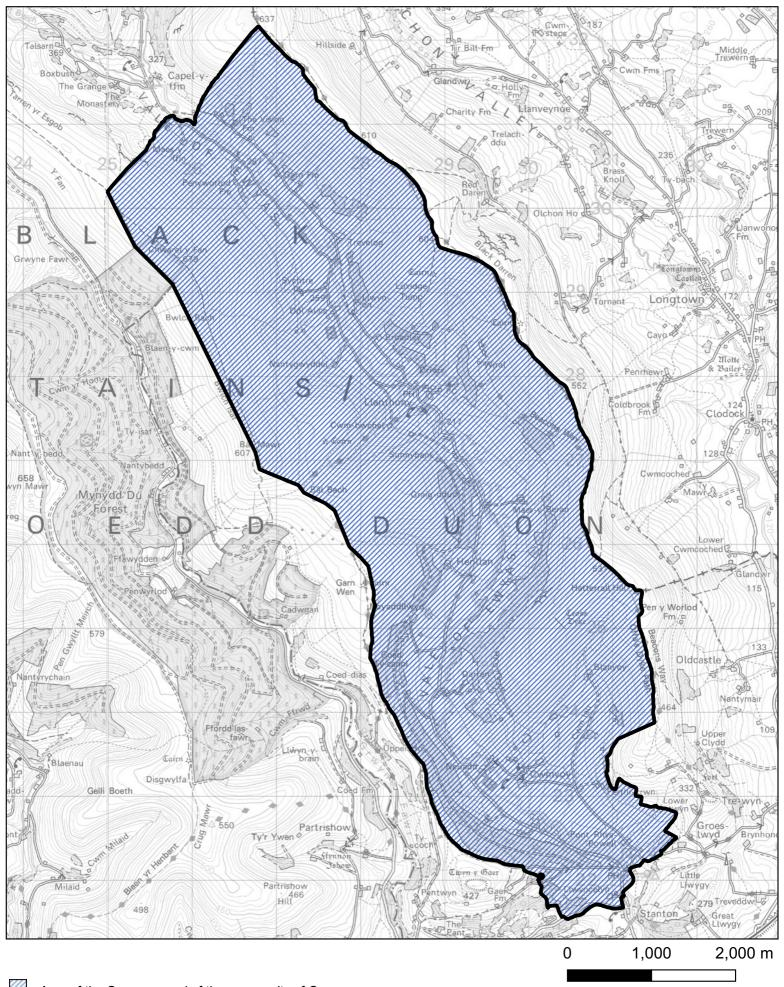


1:4,500



Pandy ward of the community of Crucorney

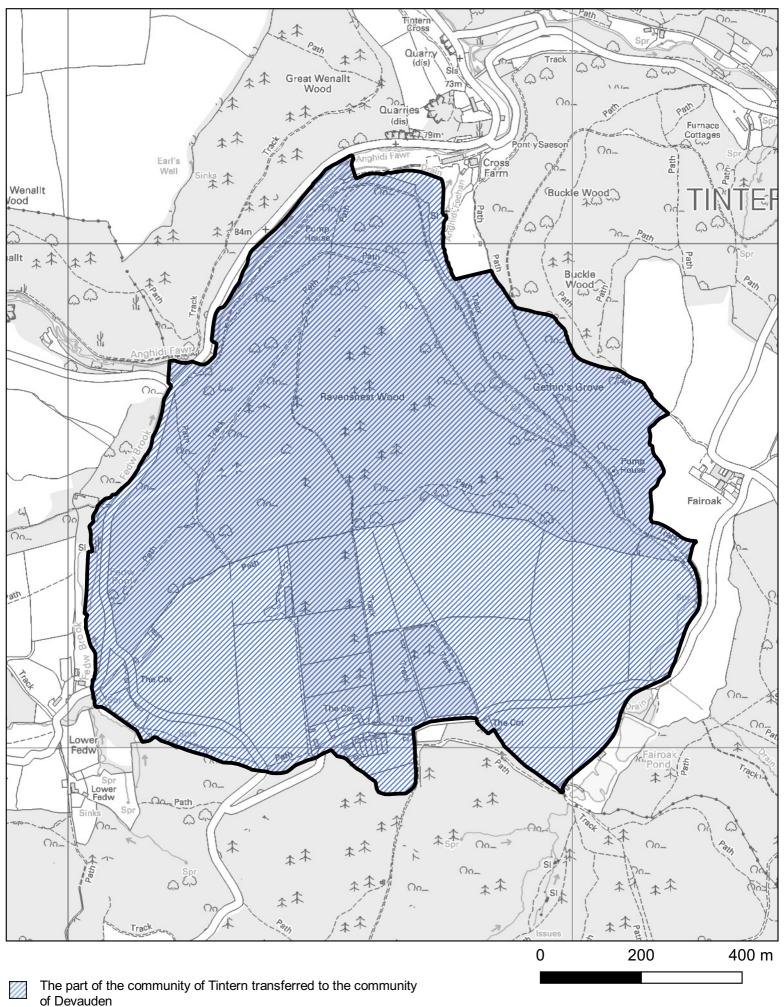




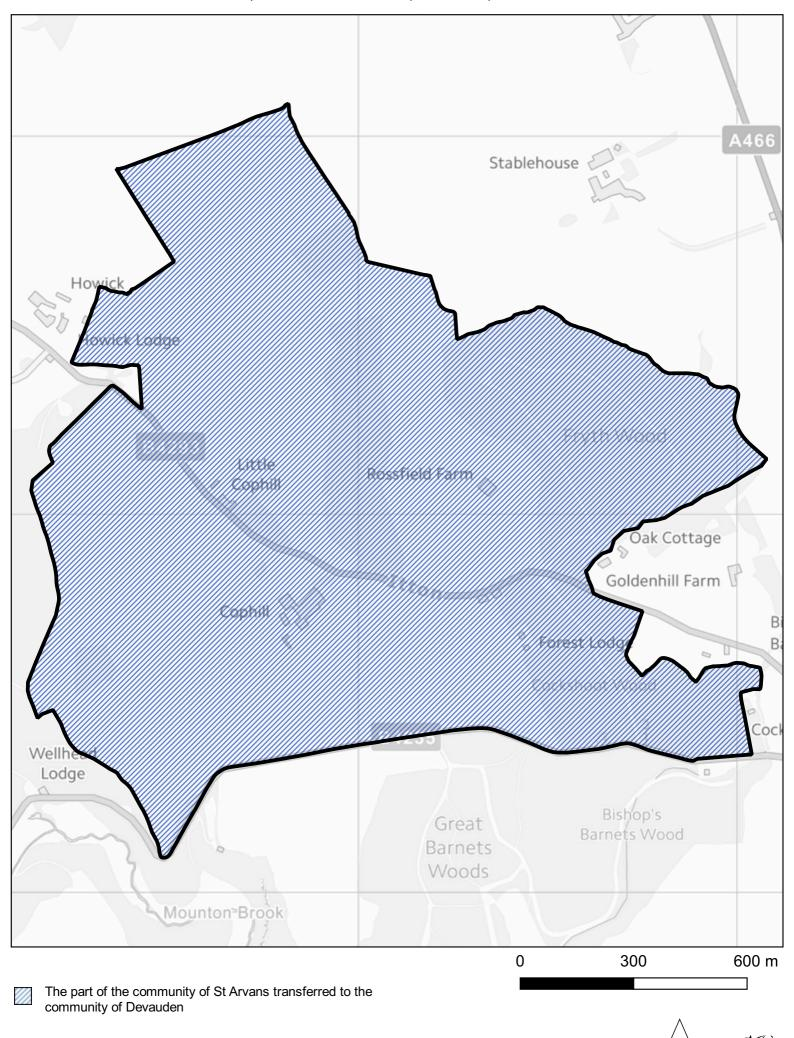
Area of the Cwmyoy ward of the community of Crucorney

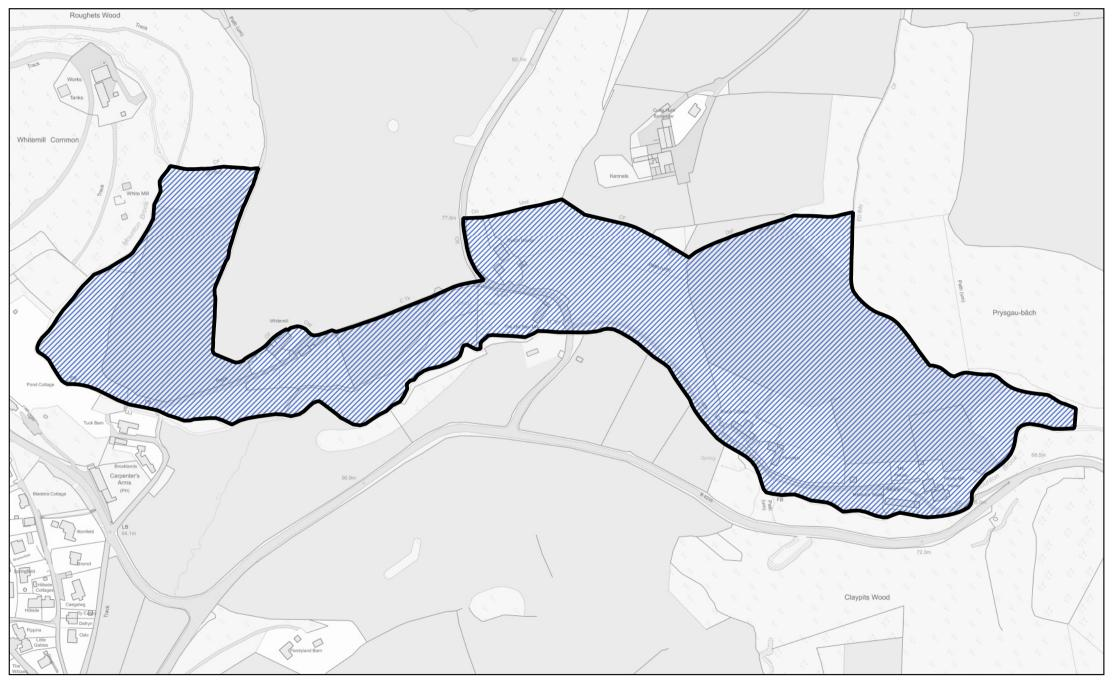












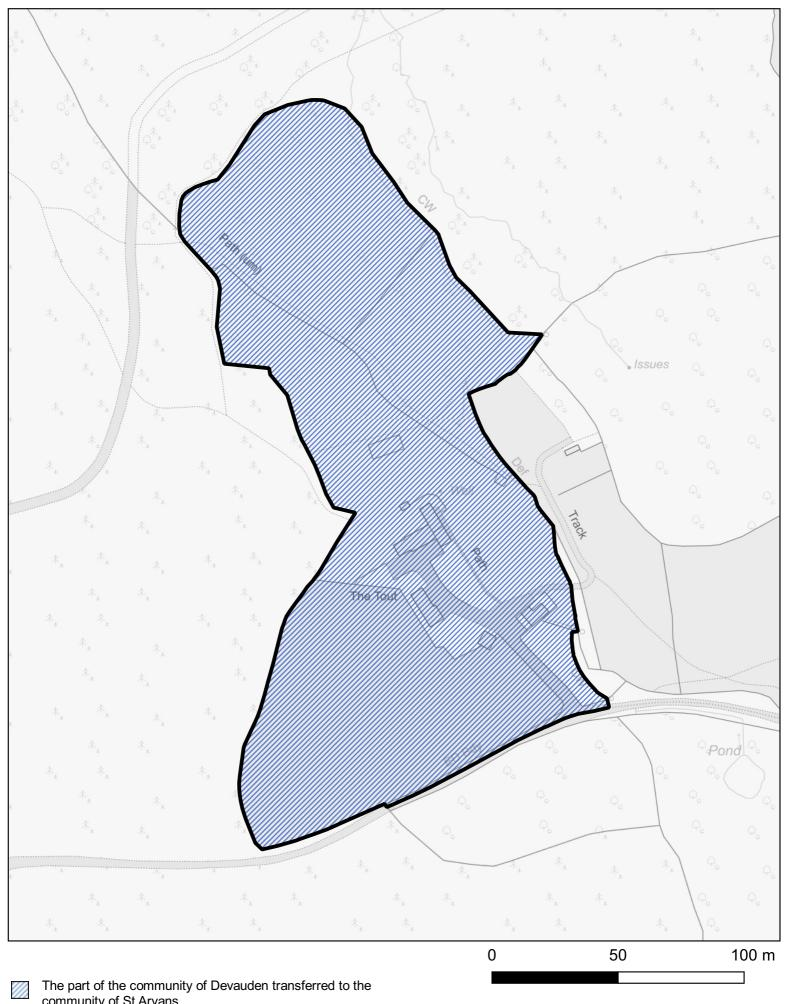
The part of the community of Shirenewton transferred to the community of Devauden

0 100 200 m

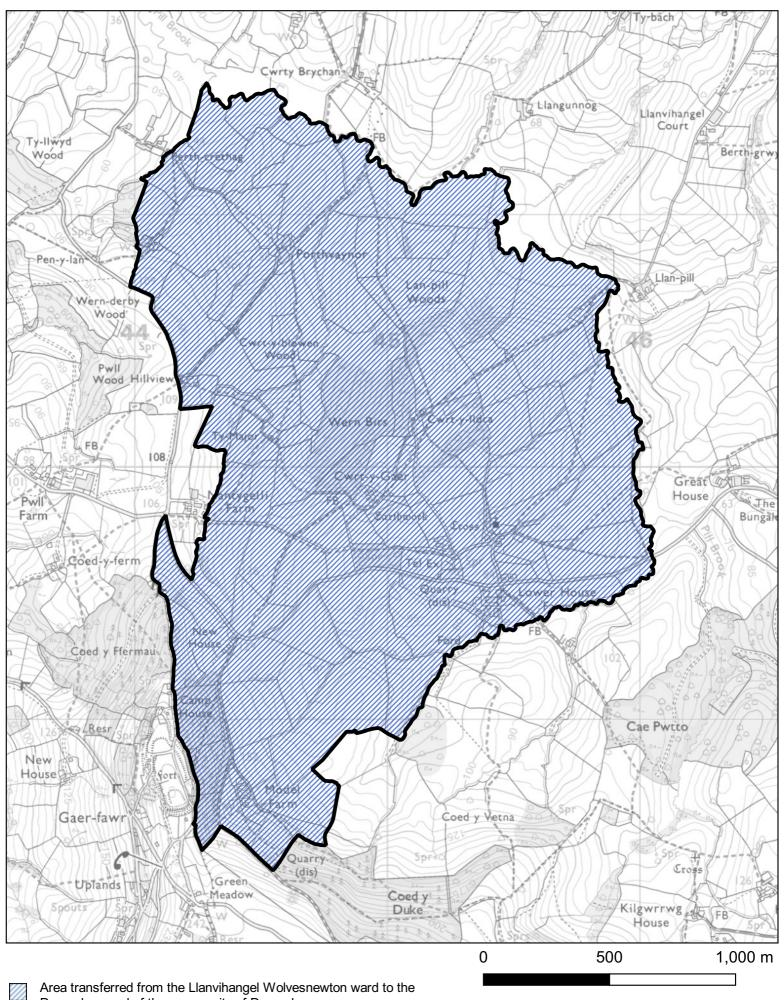


1:3,500



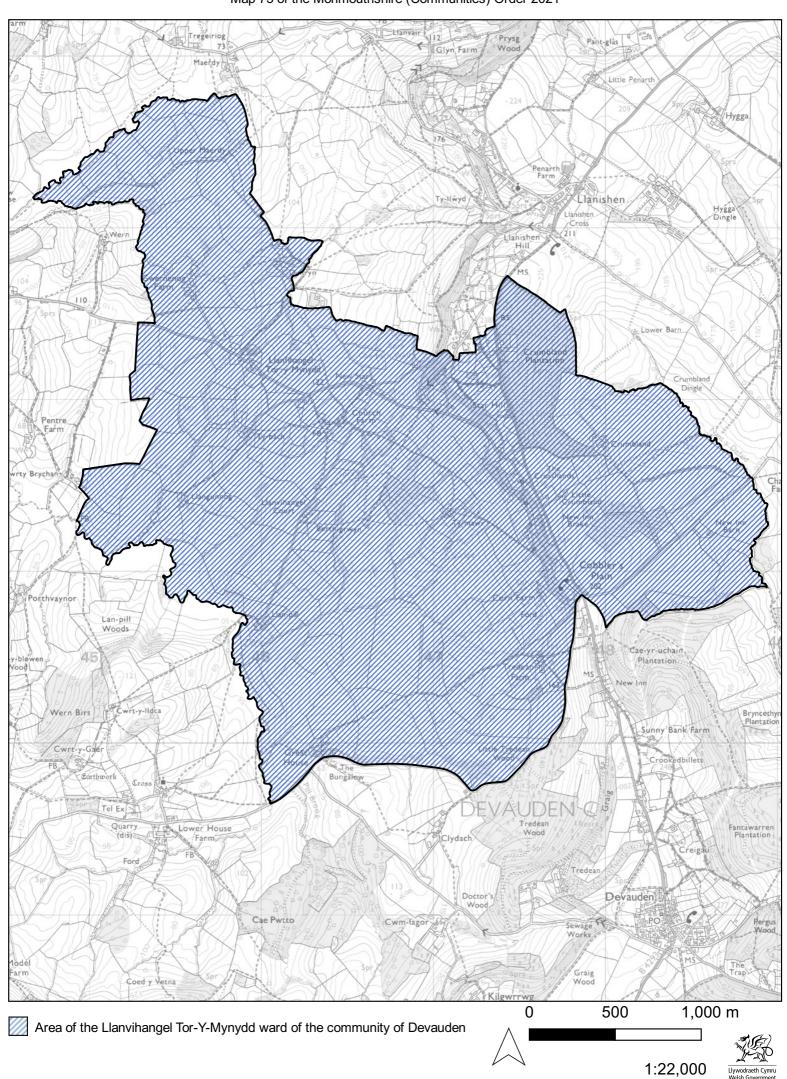


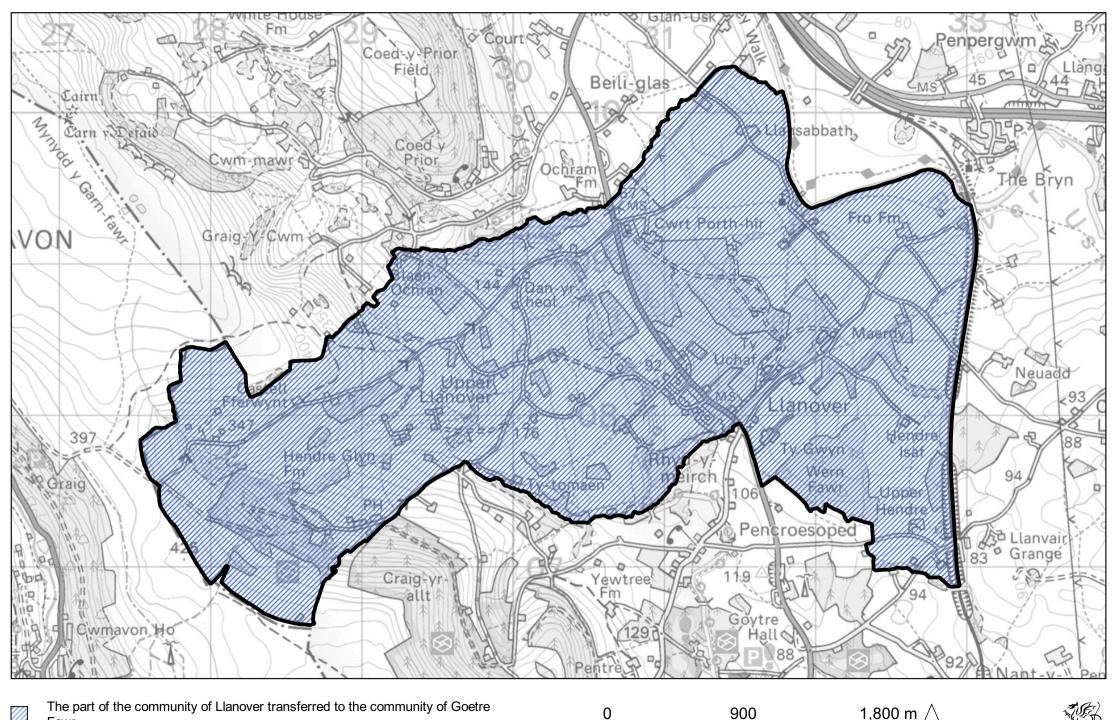
1:1,500



Devauden ward of the community of Devauden





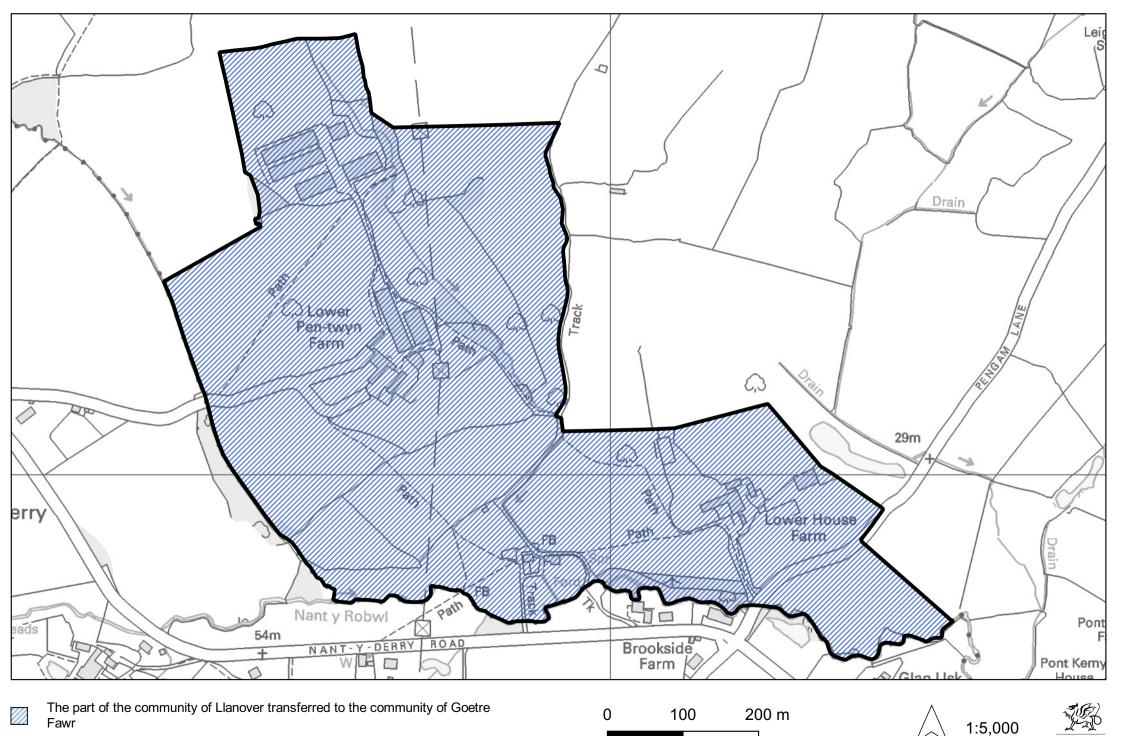


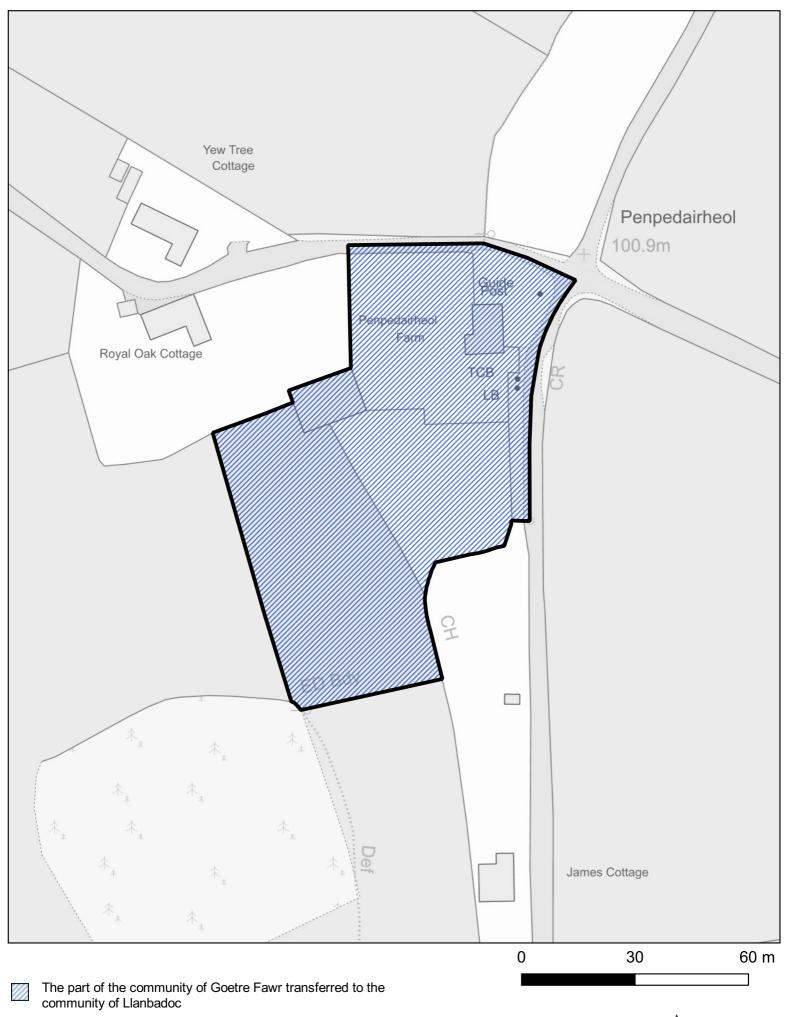
0

© Crown Copyright and database right 2021. Ordnance Survey 100021874. Welsh Government

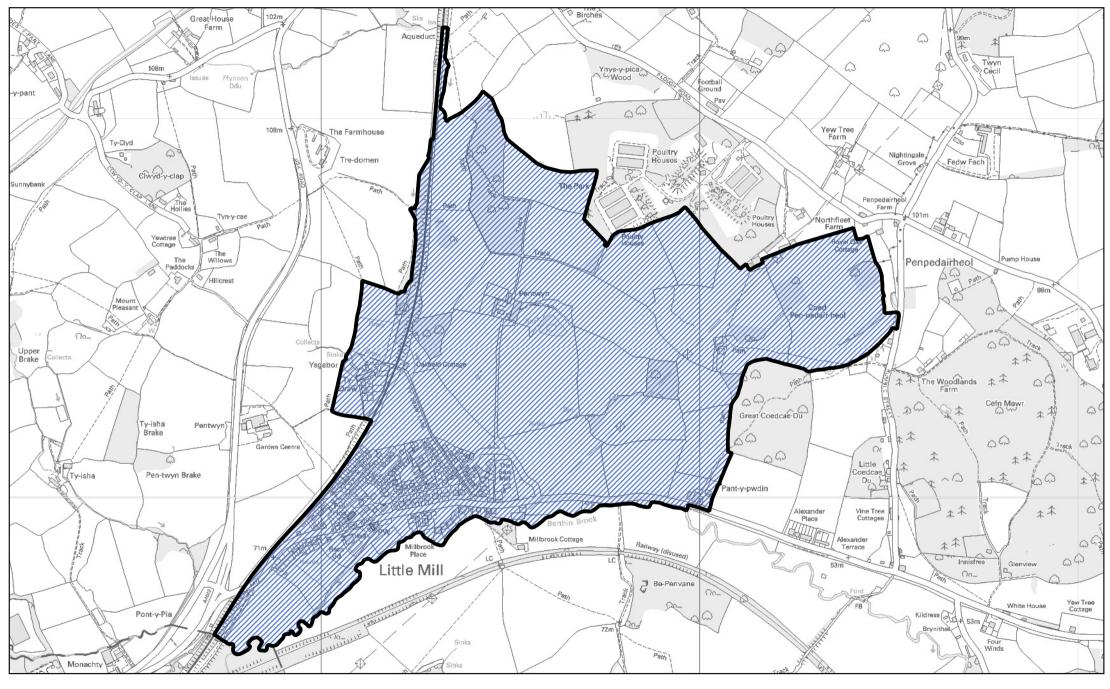
Fawr

1,800 m





1:1,000



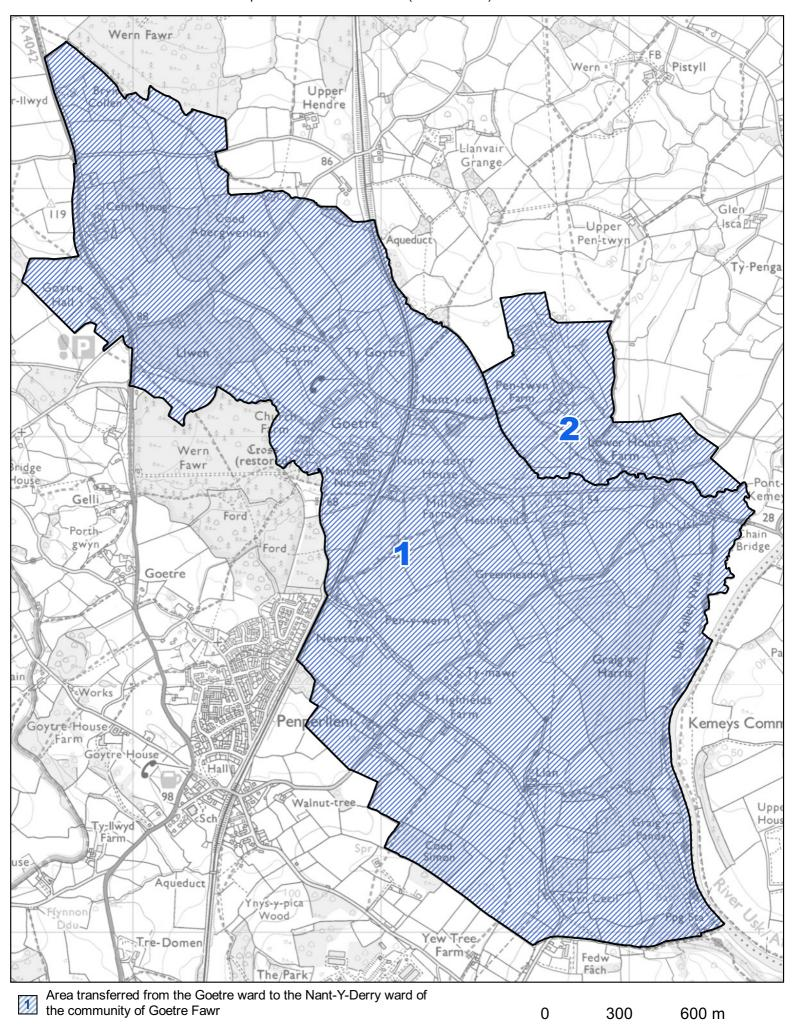
The part of the community of Goetre Fawr transferred to the community of Llanbadoc

0 300 600 m



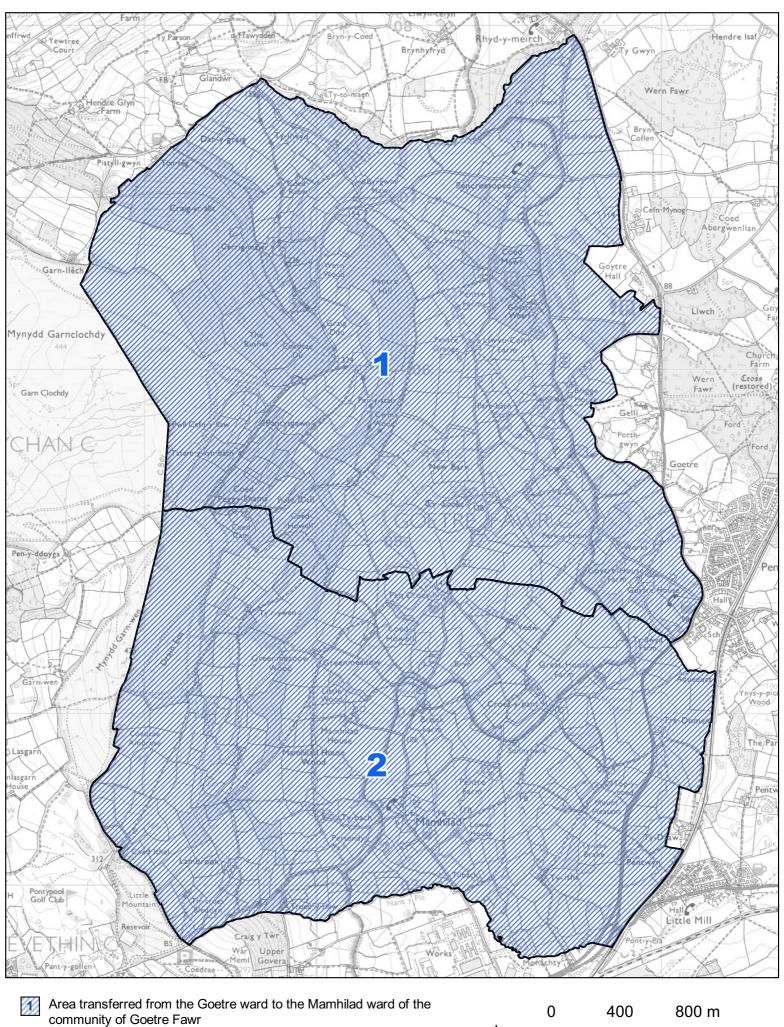
1:10,000

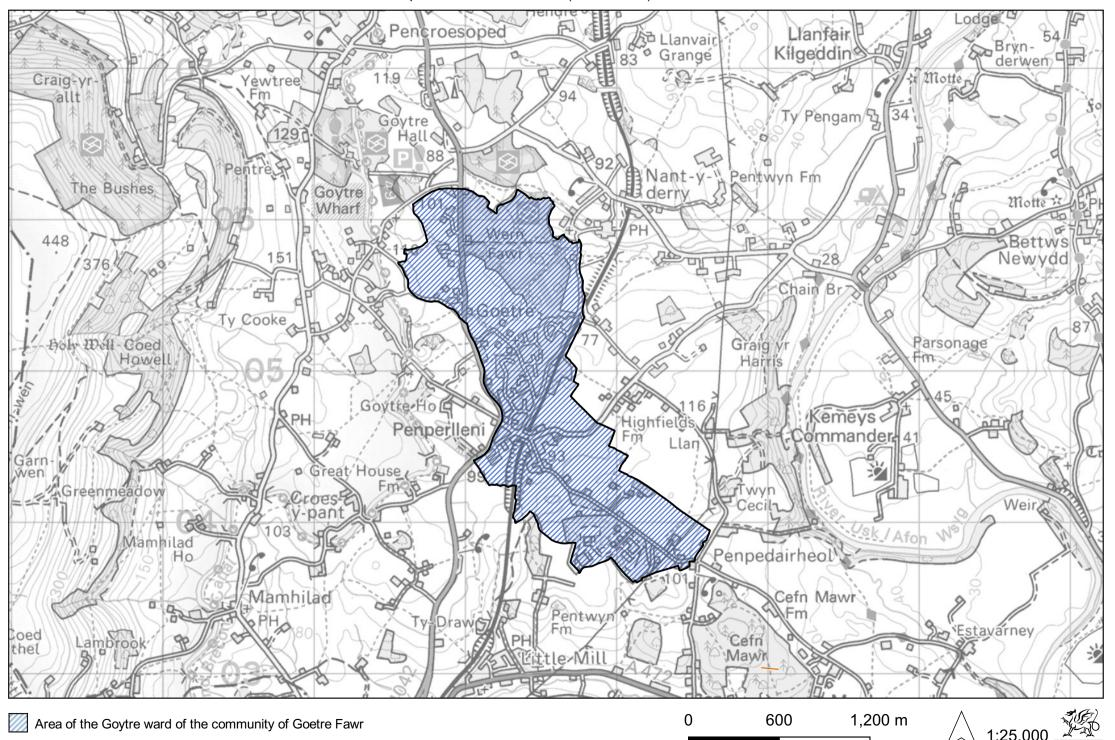


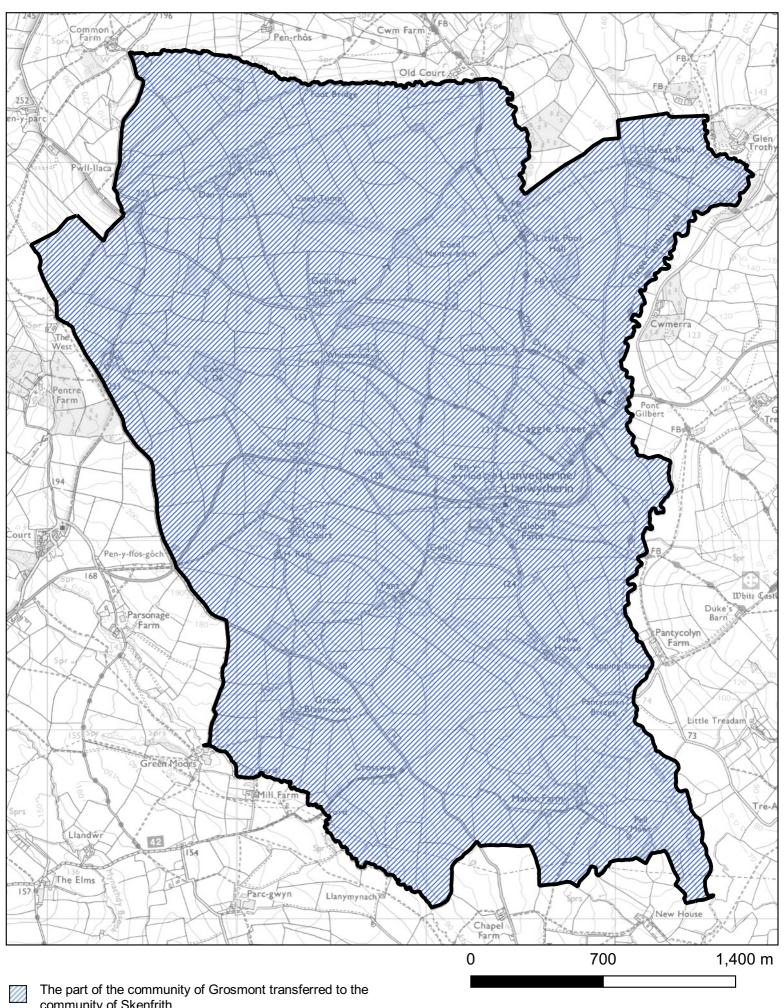


Area transferred from the Llanfair Cilgydyn ward in the community of Llanover to the Nant-Y-Derry ward of the community of Goetre Fawr

1:15,250







1:20,000

